

Map data ©2017 Google 20 mi

Fremont Black Bear Diner

5035 Mowry Ave, Fremont, CA 94538

Get on I-880 S in Newark

2 min (0.7 mi)

↑ 1. Head southwest on Mowry Ave 0.5 mi

⤴ 2. Use the right lane to merge onto I-880 S via the ramp to San Jose 0.2 mi

Follow I-880 S and CA-17 S to CA-35/Summit Rd in Lexington Hills. Take the Summit Rd exit from CA-17 S 32 min (31.3 mi)


⤴ 3. Merge onto I-880 S 17.1 mi


⤴ 4. Keep left to continue on CA-17 S 14.2 mi

 5. Take the Summit Rd exit 410 ft

Continue on Summit Rd. Take Highland Way and Eureka Canyon Rd to Hangar Way in Watsonville 1 h (25.9 mi)

 6. Turn right onto CA-35/Summit Rd 430 ft


 7. Turn left onto Summit Rd (signs for Summit Road) 4.0 mi

 8. Summit Rd turns slightly right and becomes Highland Way 1.6 mi


 9. Keep right to stay on Highland Way 5.9 mi

 10. Continue onto Eureka Canyon Rd 8.8 mi

 11. Continue onto Corralitos Rd 1.8 mi

 12. Turn left onto Freedom Blvd 2.2 mi

 13. Slight left to stay on Freedom Blvd 0.2 mi


 14. Turn right onto Airport Blvd 0.9 mi


 15. Turn left onto Hangar Way 0.4 mi


1 h 34 min (58.0 mi)


Wunderlich America


125 Hangar Way #160, Watsonville, CA 95076


-  16. Head north on Hangar Way toward Anna St 0.2 mi

-  17. Turn left onto Nielson St 0.2 mi

-  18. Turn left onto Airport Blvd 0.3 mi

-  19. Turn right onto Ranport Rd 456 ft


-  20. Turn right onto the State Route 1 S ramp 0.1 mi


-  21. Merge onto CA-1 S 44.6 mi


57 min (45.5 mi)

Bixby Creek Bridge

CA-1, Monterey, CA 93940

-  22. Head south on CA-1 S toward Coast Rd 45.7 mi

-  23. Turn left 157 ft

-  24. Turn left 118 ft



25. Turn right

0.1 mi

1 h 14 min (45.9 mi)

Plaskett Creek Campground

69345 CA-1, Big Sur, CA 93920

These directions are for planning purposes only. You may find that construction projects, traffic, weather, or other events may cause conditions to differ from the map results, and you should plan your route accordingly. You must obey all signs or notices regarding your route.